SCIENTIFIC REPORTS

Received: 5 December 2018 Accepted: 8 April 2019 Published online: 24 April 2019

OPEN Slip on a mapped normal fault for the 28th December 1908 Messina earthquake (Mw 7.1) in Italy

M. Meschis¹, G. P. Roberts¹, Z. K. Mildon², J. Robertson¹, A. M. Michetti³ & J. P. Faure Walker

The 28th December 1908 Messina earthquake (Mw 7.1), Italy, caused >80,000 deaths and transformed earthquake science by triggering the study of earthquake environmental effects worldwide, yet its source is still a matter of debate. To constrain the geometry and kinematics of the earthquake we use elastic half-space modelling on non-planar faults, constrained by the geology and geomorphology of the Messina Strait, to replicate levelling data from 1907–1909. The novelty of our approach is that we (a) recognise the similarity between the pattern of vertical motions and that of other normal faulting earthquakes, and (b) for the first time model the levelling data using the location and geometry of a well-known offshore capable fault. Our results indicate slip on the capable fault with a dip to the east of 70° and 5 m dip-slip at depth, with slip propagating to the surface on the sea bed. Our work emphasises that geological and geomorphological observations supporting maps of capable non-planar faults should not be ignored when attempting to identify the sources of major earthquakes.

The 28th December 1908 Messina earthquake (Mw 7.1) is the most destructive 20th and 21st century earthquake in Europe, with a death toll of >80,000^{1,2}, yet the geometry and kinematics of the fault that ruptured are still a source of debate. It was one of the first earthquakes in Europe in the instrumental period, transforming the study of seismicity by triggering interest in earthquake environmental effects (EEE) that we now know are crucial for understanding the geometry and kinematics of a seismic source³. The epicentre was located in the Messina Strait graben, consistent with mapped environmental effects, and deformed Quaternary and Holocene geology^{1,4-10} (Fig. 1). In the absence of a robust focal mechanism^{11,12}, or clear evidence of surface rupture³, the literature contains several suggestions for the source. However, the modelled sources in the literature^{11,13-19} do not closely coincide with faults identified through detailed geological and geomorphological mapping (Fig. 2). Instead they include both high and low angle, emergent and blind normal faults, in places crossing the coastlines where no faults are mapped in the geology, or having different strikes to mapped faults. In contrast, well-mapped high-angle capable faults around the Messina Strait, located both onshore and offshore, are known to coincide with offsets of basement stratigraphy and control the location of sedimentary basins^{9,20} (Figs 1 and 2). These offsets will have developed due to repeated faulting which offsets the surface through time, so the fact that they have not been modelled in detail is a clear omission in the study of this major earthquake. Plotting of the levelling data as a function of distance E-W reveals the potential importance of east-dipping capable faults (Fig. 3a). This plot reveals, even before modelling, that the pattern of uplift and subsidence strongly resembles that of other large normal faulting earthquakes whose relatively steep source fault dips and dip directions are well known from mapped surface ruptures and epicentre-to-rupture distances^{21,22}. This compelling observation suggests that steep, east-dipping seismic sources should be investigated for the 1908 example, and we note that some candidate mapped capable faults have this geometry (Fig. 1). Additionally, previous modelling attempts have used simple planar fault geometries that do not replicate the complexity of the mapped traces of capable faults. We have included non-planar faults whose curvilinear fault traces continue to depth with a cylindrical geometry, by using published methods²³.

With the above in mind, here we attempt to constrain the location, dip and slip of the fault that ruptured using levelling measurements from 1907–1909^{4,24,25}.

¹Department of Earth and Planetary Sciences, Birkbeck, University of London, London, UK. ²School of Geography, Earth and Environmental Sciences, University of Plymouth, Plymouth, UK. ³Università degli Studi dell'Insubria, Como, Italy. ⁴Institute for Risk and Disaster Reduction, UCL, London, UK. Correspondence and requests for materials should be addressed to M.M. (email: marco.meschis.14@ucl.ac.uk)

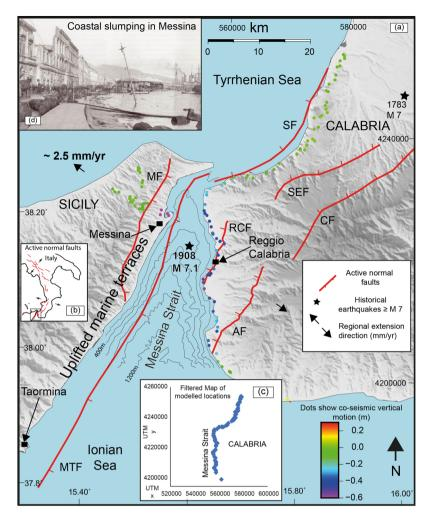
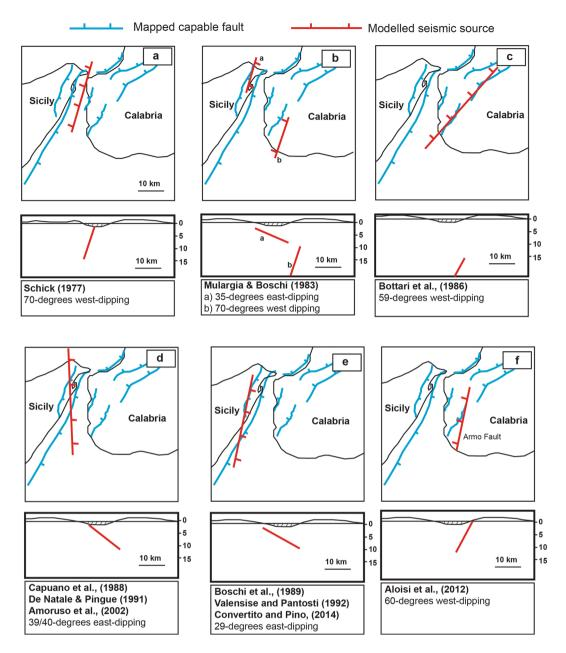


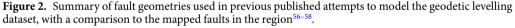
Figure 1. Map of the Messina Strait with well-known Quaternary normal faults^{7,9}. Coloured dots represent the co-seismic vertical movement mapped by Loperfido (1909). Messina Fault (MF); Messina-Taormina Fault (MTF); Armo Fault (AF); Reggio Calabria Fault (RCF); Sant'Eufemia Fault (SEF); Cittanova Fault (CF); Scilla Fault (SF). Panel (a) is located in (b). (c) Filtered levelling data used in the modelling. (d) Port of Messina town affected by coastal slumping after the earthquake; photo was published by ref.¹² and it is available to the following website: http://historyofgeology.fieldofscience.com/2010/12/28-december-1908-earthquake-of-messina.html.

Geological and Seismological Background

The Messina Strait separates Sicily from Calabria in southern Italy, and is a down-faulted area between inward-dipping Quaternary normal faults^{7,9,10,26} (Fig. 1). In general, the normal faults offset thrust sheets of Palaeozoic metamorphic and igneous rocks that were intercalated during Alpine thrusting, during and after the Oligocene-Miocene, revealed by over-thrusts of gneisses and schists onto Oligocene-Miocene flysch sed-iments^{26,27}. Capable normal faults onshore are well-known and mapped^{7,9,28} (Fig. 2), and those offshore are constrained with seismic reflection and bathymetric data⁹. Some studies suggest the existence of an offshore structure, the so-called "Taormina Fault," that offsets the pre-Pleistocene basement, and propagated upwards to produce a fault-related syncline along its trace from Messina town to Taormina town (herein named "The Messina-Taormina Fault, MTF)^{10,28-31} (Fig. 1), actively deforming sequences of Late Quaternary marine terraces and Holocene coastal notches^{28,30,31}. In contrast, other studies advocate less confidence concerning offshore fault locations³². However, it is known that offshore active Quaternary faults with footwall uplift are required to produce the spatially-variable uplift of mapped palaeoshorelines onshore outcropping between Messina town and Taormina town^{28,29,31,33} (Fig. 1). Extension across the Messina Strait implied by GPS of ~2.5 mm/yr³⁴, and the fault has been imaged offshore with geophysical data⁹.

The 28th December 1908 Messina earthquake (Mw 7.1; 05:20.27 CET) affected the area, including the cities of Messina and Reggio Calabria, with devastating MCS intensities up to XI^{3,35,36}. Eleven historic seismograms are available, but the spatial distribution and azimuthal coverage limit the seismological information that can be derived^{3,11,37,38}. Investigations on earthquake environmental effects (EEE) have been carried out³; these included searches for ground ruptures, ground shaking, liquefaction, coastal retreat, gas emissions, slope movements both





on land and submarine, acoustic and light effects and hydrological anomalies; although many environmental

effects were noted, no clear surface ruptures were identified. With the lack of a clear surface rupture, the main indications of primary co-seismic effects are ground elevation changes in Sicily and Calabria (Fig. 3a). A tsunami inundated both sides of the Messina Strait with run-up reaching 13 m in place³. We note that it has been suggested that many of the levelling benchmarks were reached by the tsunami²⁵, raising concerns that some may have been disturbed. For example, contemporary coastal slumping is reported in the port of Messina (Fig. 1, inset a; see ref. ¹² for a further details). Also, the mountains along the Sicilian coast were affected by landsliding^{39,40} (Fig. 1), raising concerns about disturbance of levelling sites on these steep mountainous slopes. However, it has been pointed out that, in general, there is "good coherence amongst the data"³, an inference that is supported by the systematic changes in uplift/subsidence with distance (Fig. 3a). We interpret this coherence, as do others^{11,13–18}, to mean that a primary signal of the co-seismic motions produced by the earthquake survives in the data. Moreover, the severe tsunami effects have been related to co-seismic displacement of the sea floor in the Messina offshore³; this evidence might explain why the extensive surface fault ruptures expected on land for such a large magnitude event have not been described in the literature.

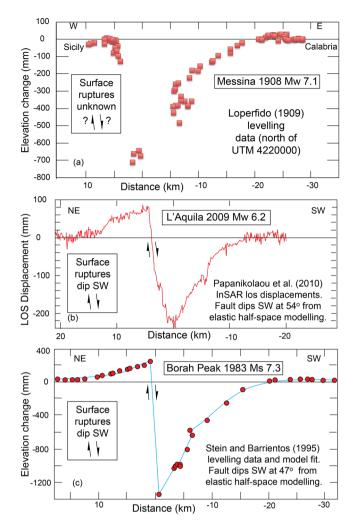
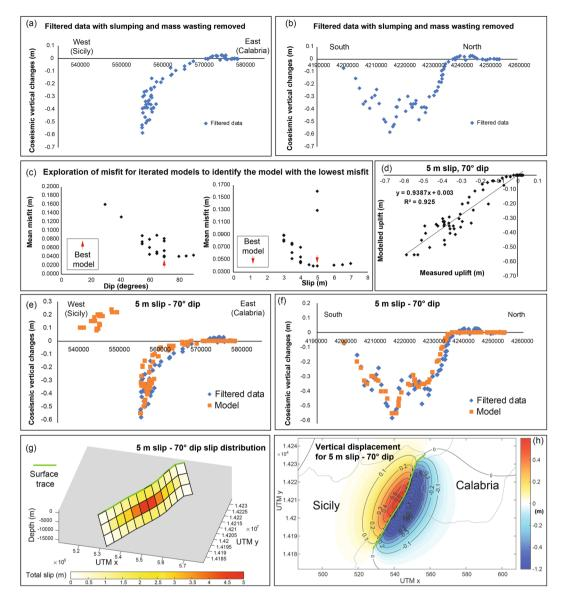


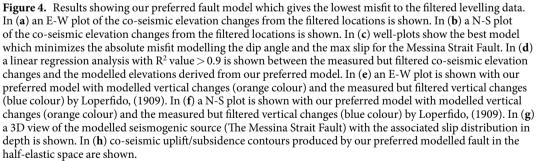
Figure 3. Comparison of observed co-seismic elevation changes for three normal faulting earthquakes, where the dip direction of the surface rupture is known for only two of the examples. (**a**) the 1908 Messina Earthquake; (**b**) the 2009 L'Aquila Earthquake; (**c**) the 1983 Borah Peak Earthquake.

.....

Modelling Results

The profile of the co-seismic vertical deformation motions compared to other well-mapped normal faulting surface ruptures in Figs 3a and 4a suggests, even before modelling, that an east-dipping fault is likely to be responsible for the earthquake. There are some candidate faults of this kind (Fig. 1), such as (a) the onshore mapped fault that dips east (the Messina Fault, MF), located ~4 km west of Messina, that separates Palaeozoic basement metamorphic rocks from Miocene-recent sediments^{7,26}, and (b) the offshore Messina-Taormina Fault (MTF) that is suggested to be an active normal fault as it is thought to deform Late Quaternary marine terraces and Holocene coastal notches^{29-31,33}. There is no field evidence of recent co-seismic displacement on the onshore fault scarp of the east-dipping "Messina Fault" ("MF" in Fig. 1), west of Messina town³; however, for completeness, we first attempted models that ruptured this ~25 km long onshore mapped fault. We were unable to reproduce the location and magnitude of the deformation (see Electronic Supplementary Materials ESM1 and ESM2 which detail the iterations performed). We then modelled the 58 km long offshore Messina-Taormina Fault described in the literature^{27-29,31}. In particular, we iterated both the dip and amount of slip on this fault starting from values of 55° and 3 meters (see Fig. 4c). We found that although co-seismic tectonic subsidence was essentially in the correct location, 3 m of slip was unable to produce enough subsidence for fault dip values incrementally increased between 55° and 70°. We then increased the slip incrementally up to 7 m (with intervals of 0.5 m), trying fault dip values between 55° and 70°, for each slip magnitude. We also tried to model "low-dipping angle" faults with dip angle $<45^{\circ}$ (Fig. 4c) but we were not able to replicate the co-seismic deformation, obtaining higher misfit values (Fig. 4c). We also tried steeper dips up to 90°. Figure 4c shows the model that minimizes the misfit between measured and modelled uplift values is for a 70° dip and 5 m dip-slip, with surface slip of 50 cm, suggesting that the Messina-Taormina Fault is the capable fault that ruptured in the earthquake, with rupture on the sea-bed (models with higher misfits are shown in ESM1 and ESM2). Note that the absolute misfit represents the mean difference between the measured elevations from levelling data⁴, and the modelled elevations for each considered model; linear regression between these two datasets also describes the robustness of this correlation with the





 R^2 value > 0.9 (Fig. 4d for our best model and Electronic Supplementary ESM1 and ESM2). Our best-fit model implies a magnitude of Mw 7.04, close to the well-accepted magnitude of Mw 7.1 proposed for the 1908 Messina earthquake¹⁸. We also iterated the rake, for the 70° and 5 m slip model, from -95° to -135° to investigate whether dextral slip was involved, bearing in mind that the error on the original vertical measurements is stated to be $\pm 0.005 m^{18}$. Although the mean misfit for a rake of -105° was lower than that for -90° by 0.002 m, this is smaller than the uncertainty of the measurements, so the results are indistinguishable. Thus, the effect of changing the rake appears not to be resolvable and, although we have not excluded a minor dextral slip component, we report the -90° rake results as our preferred model (see ESM1). Therefore, we found that including dextral slip does not significantly improve our solution. It may be possible to improve our dip-slip model by using a more sophisticated slip-distribution (e.g. compare with the relatively simple slip distribution for our best fit model in Fig. 4g).

However, as slumping of the coast and mass wasting on steep slopes^{38,39} may degrade the dataset, it is perhaps doubtful whether a more sophisticated model is warranted. Note that our proposed slip at depth model of 5 m provides an explanation for the highest co-seismic subsidence recorded in Reggio Calabria town (Figs 3 and 4), previously used^{15,17} as a constraint to propose more sophisticated slip models.

In summary, we show for the first time that the herein named Messina-Taormina Fault (formerly the "Taormina Fault"), already considered to be an active normal fault^{29–31,33}, and partially accommodating the NW-SE-oriented GPS-based ~2.5 mm/yr crustal extension³⁴ affecting the Messina Strait, is likely to be the source for the most destructive earthquake recorded in Europe in the 20th and 21st centuries.

Discussion

We show that the 1907–1909 data resemble levelling data from other normal faulting earthquakes if projected onto an east-west transect (Fig. 3) instead of being plotted by levelling location number^{11,18}. We have identified a known east-dipping fault^{29–31,33} in an offshore location as the likely seismic source, with a 70° dip, and 5 m slip with slip reaching the surface on the sea bed. (Fig. 4); this is consistent with the lack of contemporary reports of surface ruptures onshore.

Several previous models have attempted to resolve the long-lasting debate about which seismogenic source could have produced the 1908 Messina Earthquake^{11,13-18} (Fig. 2). It is understandable why early models did not utilise mapped faults as the fault map has evolved through time, particularly in the last few decades⁴¹; our modelling did utilise mapped faults. We emphasize that valuable information is contained within historical reports and we hope that our findings give fresh impetus to studies of historical accounts of past earthquakes. However, we also emphasize that insights into such historical data may be facilitated by recognizing the importance of clear geological and geomorphic faulted offsets in a region rather than proposing fault models that do not have a clear geological or geomorphic expressions^{11,13-17} (Fig. 2). It is important to note that we have not excluded that more complex slip distributions, or models with multiple closely-spaced ruptures^{42,43}, may produce lower values of misfit between modelled and measured co-seismic movements, but this is beyond the purpose of this paper. We also stress that several studies show that it is an accepted approach to use a simple "single-fault model" to depict fault sources for normal faulting-related damaging earthquakes such as the 1983 Borah Peak Earthquake (Mw 7)²¹, the 2006 Mozambique Earthquake (Mw 7)⁴⁴, the 2008 Dangxiong Earthquake in the southern Tibetan Plateau (Mw 6.3)⁴⁵, the 2008 Nima Earthquake in Tibet (Mw 6.4)⁴⁶ and the 2009 L'Aquila Earthquake in Italy (Mw $(6.3)^{47}$. Indeed, it is arguably a simpler scientific scenario to propose known mapped capable faults as potential earthquake sources than proposing previously-unknown and unmapped seismogenic sources. In this case, it was simply a matter of re-plotting the data to show variation in vertical motions with distance across the strike of the mapped Quaternary active and capable faults that produced the new insight (Fig. 3). Lastly, we stress that our preferred fault source model for the 1908 Messina Earthquake shown in this paper could provide new input parameters for tsunami modellers, trying to gain new insights about another long and highly-debated issue regarding the tsunami that occurred after the 1908 earthquake. Indeed, there is no agreement about the cause of the tsunami; some authors propose a prominent submarine landslide as a cause of the tsunami^{48,49}, while others rule this out⁵⁰. An alternative hypothesis suggests a composite cause, with a co-seismic seafloor displacement alongside a prominent submarine landslide within the Messina Strait⁵¹.

Method

We have re-plotted levelling data from the 1907–1909 survey (the data table is from ref.¹⁸, re-presenting the original data from ref.⁴) projected onto an E-W line, quasi perpendicular to the ~NNE-SSW strike of the Quaternary normal faults around the Messina Straits. We chose an E-W transect because the Quaternary faults have curvilinear traces and we have no a priori knowledge of which one or which part of them ruptured. Thus, an E-W transect was chosen to study the simplest question of whether the fault dips generally to the east or west. Figure 3a shows a plot of the levelling data on a E-W oriented transect. There is a clear signal of subsidence for the Calabrian sites. Benchmarks from Sicily show subsidence, with the exception of 4 locations with very minor uplift (<0.007 m), whose magnitude is, in any case, less than the error on the measurements, so we cannot rule out subsidence for these as well. The lack of clear uplift is unusual for the footwall of a normal faulting earthquake^{21,44–46,52}. For this reason, we have questioned whether benchmarks located on the Sicilian side could have been affected by secondary processes. Indeed, previous studies³⁹ including work by ISPRA (the Italian Institute for Environmental Protection and Research) show that the entire Sicilian side, where the highly-fractured and deformed Palaeozoic bedrock outcrops³⁹, is affected by landslide processes of rock fall, and in places rotational/translational rock slides^{39,40}. The footwall sites mentioned above are either affected by coastal slumps (Fig. 1d) or exist on slopes of 10-25° for which we suspect mass-wasting (see ESM3). We have therefore decided to filter out benchmarks on the Sicilian side to address concerns that they may have been disturbed by either mass wasting on steep slopes in the mountains west of Messina^{39,40}, by slumping of the harbour within Messina¹², or disturbance by the tsunami. This filtering removed data points in Sicily, and some from the extreme south of Calabria region where we suspect coastal disturbance (see Figs 1 and 4a, and ESM1 for data included and excluded from the modelling). We then input the curvilinear traces of the mapped normal faults into the Coulomb 3.4 software^{53,54}, using a new Matlab code²³. This code enables us to model vertical and horizontal displacements arising from earthquakes on faults with variable-strike geometry. It is well established that fault geometry influences Coulomb stress transfer^{23,53,55}, and therefore will influence strain and displacements surrounding the causative fault. We iterated the location of the fault, the dip and dip direction of the fault, the amount of slip at depth and hence the amount of slip at the surface. We recorded the absolute misfit between measured and modelled uplift and subsidence for each of the 114 levelling locations from ref.⁴ for each model run. Our preferred model minimizes the misfit in the filtered sub-set of the data (Fig. 4). We also iterated the rake for the case of 5 m slip on the 70° dip of the MTF. In particular, our modelling concentrated on well-known and mapped active faults, in agreement with the geology and geomorphology characterizing the Messina Strait, in contrast to previous models. We show the results of all the model runs in Electronic Supplementary Materials ESM1 and ESM2, and our preferred model in Fig. 4.

Conclusions

Re-examination of levelling data from 1907–1909 reveals that the Mw 7.1 1908 Messina earthquake ruptured a 70° east-dipping normal fault with 5 m dip-slip at depth, and slip at the surface, 15 km down-dip width, with the surface rupture located offshore on a mapped Quaternary active fault, the Messina-Taormina Fault (former "Taormina Fault"). Our work should re-invigorate the drive to link mapped capable faults with historical earthquakes rather than ignoring the valuable insights that the geology and geomorphology can bring.

Data Availability

All data generated during this study are included in the Supplementary Information files (ESM1, ESM2 and ESM3).

References

- 1. Mercalli, G. Contributo allo studio del terremoto calabro-messinese del 28 dicembre 1908. Cooperativa tipografica (1909).
- 2. Baratta, M. La catastrofe sismica calabro-messinese (28 dicembre 1908): relazione alla Società geografica italiana. (1910).
- 3. Comerci, V. et al. Environmental effects of the December 28, 1908, Southern Calabria–Messina (Southern Italy) earthquake. Natural Hazards 76, 1849–1891 (2015).
- 4. Loperfido, A. Livellazione geometrica di precisione eseguita dall'IGM sulla costa orientale della Sicilia, da Messina a Catania, a Gesso ed a Faro Peloro e sulla costa occidentale della Calabria da Gioia Tauro a Melito di Porto Salvo. Relazione della Commissione Reale incaricata di designare filezone più adatte per la ricostruzione degli abitati colpiti dal terremoto del 28 dicembre 1908 o da altri precedenti (1909) 131–156 (1909).
- 5. Platania, G. Il maremoto dello Stretto di Messina del 28 Dicembre 1908. Bollettino della Societa Geologica Italiana 22, 369-458 (1909).
- 6. Valensise, G. & Pantosti, D. A 125 Kyr-long geological record of seismic source repeatability: the Messina Straits (southern Italy) and the 1908 earthquake (M s 7/2). *Terra Nova* **4**, 472–483 (1992).
- 7. Monaco, C. & Tortorici, L. Active faulting in the Calabrian arc and eastern Sicily. Journal of Geodynamics 29, 407-424 (2000).
- 8. Ferranti, L. *et al.* The contribution of regional uplift and coseismic slip to the vertical crustal motion in the Messina Straits, southern Italy: Evidence from raised Late Holocene shorelines. *Journal of Geophysical Research* **112**, B06401 (2007).
- 9. Doglioni, C. et al. The tectonic puzzle of the Messina area (Southern Italy): Insights from new seismic reflection data. Scientific Reports 2, 970 (2012).
- Ridente, D., Martorelli, E., Bosman, A. & Chiocci, F. L. High-resolution morpho-bathymetric imaging of the Messina Strait (Southern Italy). New insights on the 1908 earthquake and tsunami. *Geomorphology* 208, 149–159 (2014).
- Amoruso, A., Crescentini, L. & Scarpa, R. Source parameters of the 1908 Messina Straits, Italy, earthquake from geodetic and seismic data. Journal of Geophysical Research: Solid Earth 107, ESE 4-11 ESE 4-11 (2002).
- Aloisi, M. *et al.* Reply to 'Comments on the paper "Are the source models of the M 7.1 1908 Messina Straits earthquake reliable? Insights from a novel inversion and sensitivity analysis of levelling data" by Aloisi *et al.* (2012)? *Geophysical Journal International* 197, 1403–1409 (2014).
- 13. Schick, R. Eine seismotektonische Bearbeitung des Erdbebens von Messina-im Jahre 1908. Geologisches Jahrbuch Reihe E, Band E 11 (1977).
- 14. Mulargia, F. & Boschi, E. The 1908 Messina earthquake and related seismicity. *Earthquakes: observation, theory and interpretation* 493–518 (1983).
- Capuano, B. Y. P., Natale, G. D. E., Gasparini, P., Pingue, F. & Scarpa, R. A model for the 1908 Messina Straits (Italy) earthquake by inversion of levelling data. *Bulletin of the Seismological Society of America* 78, 1930–1947 (1988).
- Boschi, E., Pantosti, D. & Valensise, G. Modello di sorgente per il terremoto di Messina del 1908 ed evoluzione recente dell'area dello Stretto. Atti VIII Convegno GNGTS, Roma 1989 (1989) 245–258 (1989).
- De Natale, G. & Pingue, F. A Variable Slip Fault Model For the 1908 Messina Straits (Italy) Earthquake, By Inversion of Levelling Data. *Geophysical Journal International* 104, 73–84 (1991).
- Aloisi, M. et al. Are the source models of the M 7.1 1908 Messina Straits earthquake reliable? Insights from a novel inversion and sensitivity analysis of levelling data" by Aloisi et al. (2012). Geophysical Journal International 192, 1025–1041 (2013).
- Convertito, V. & Pino, N. A. Discriminating among distinct source models of the 1908 Messina Straits earthquake by modelling intensity data through full wavefield seismograms. *Geophysical Journal International* 198, 164–173 (2014).
- Monaco, C., Tortorici, L., Nicolich, R., Cernobori, L. & Costa, M. From collisional to rifted basins: an example from the southern Calabrian arc (Italy). *Tectonophysics* 266, 233–249 (1996).
- 21. Stein, R. S. & Barrientos, S. E. Planar high-angle faulting in the basin and range: Geodetic analysis of the 1983 Borah Peak, Idaho, earthquake. *Journal of Geophysical Research* **90**, 11355 (1985).
- 22. Papanikolaou, I., Roberts, G., Foumelis, M., Parcharidis, I. & Lekkas, E. The Fault Geometry and Surface Ruptures, the Damage Pattern and the Deformation Field of the 6th and 7th of April 2009, Mw = 6. 3 and Mw = 5. 6 Earthquakes in L'Aquila (Central Italy) Revealed by Ground and Space Based Observations. **12**, 73–87 (2010).
- Mildon, Z. K., Toda, S., Faure Walker, J. P. & Roberts, G. P. Evaluating models of Coulomb stress transfer: Is variable fault geometry important? *Geophysical Research Letters* 43(12), 407–12,414 (2016).
- 24. Costanzi, G. I risultati della revisione della livellazione in Calabria e in Sicilia dopo il terremoto del 1908. (1910).
- De Stefani, C. La livellazione sul litorale calabro-siculo dopo il terremoto del 1908. Bollettino della Società Geologica Italiana 29, 223–231 (1910).
- Ghisetti, F. & Vezzani, L. Different styles of deformation in the calabrian arc (Southern Italy): Implications for a seismotectonic zoning. *Tectonophysics* 85, 149–165 (1982).
- 27. Malinverno, A. & Ryan, W. B. F. Extension in the Tyrrhenian Sea and shortening in the Apennines as result of arc migration driven by sinking of the lithosphere. *Tectonics* 5, 227–245 (1986).
- Catalano, S. & De Guidi, G. Late Quaternary uplift of northeastern Sicily: Relation with the active normal faulting deformation. Journal of Geodynamics 36, 445–467 (2003).
- Stewart, I. S., Cundy, A., Kershaw, S. & Firth, C. Holocene coastal uplift in the taormina area, northeastern sicily: Implications for the southern prolongation of the calabrian seismogenic belt. *Journal of Geodynamics* 24, 37–50 (1997).
- De Guidi, G., Catalano, S., Monaco, C. & Tortorici, L. Morphological evidence of Holocene coseismic deformation in the Taormina region (NE Sicily). *Journal of Geodynamics* 36, 193–211 (2003).
- Pavano, F., Pazzaglia, F. J. & Catalano, S. Knickpoints as geomorphic markers of active tectonics: A case study from northeastern Sicily (southern Italy). *Lithosphere* 8, 633–648 (2016).
- Argnani, A. et al. The results of the Taormina 2006 seismic survey: Possible implications for active tectonics in the Messina Straits. Tectonophysics 476, 159–169 (2009).

- Catalano, S., De Guidi, G., Monaco, C., Tortorici, G. & Tortorici, L. Long-term behaviour of the late Quaternary normal faults in the Straits of Messina area (Calabrian arc): Structural and morphological constraints. *Quaternary International* 101–102, 81–91 (2003).
- Serpelloni, E., Anzidei, M., Baldi, P., Casula, G. & Galvani, A. Crustal velocity and strain-rate fields in Italy and surrounding regions: new results from the analysis of permanent and non-permanent GPS networks. *Geophysical Journal International* 161, 861–880 (2005).
- 35. Oddone, E. Appunti fisici per lo studio del terremoto di Sicilia e Calabria. Annali della Societa' degli Ingegneri ed Architetti Italiani 7 (1909).
- 36. Rizzo, G. B. Relazione sul terremoto di Messina e della Calabria nel 28 dicembre 1908 (1909).
- 37. Pino, N. A., Giardini, D. & Boschi, E. Italy, earthquake' Waveform modeling of regional seismograms. 105 (2000).
- Pino, N. A. In *Il terremoto e il maremoto del 28 dicembre del 1908-Analisi sismologica, impatto, prospettive* (2008).
 Goswami, R., Mitchell, N. C. & Brocklehurst, S. H. Distribution and causes of landslides in the eastern Peloritani of NE Sicily and
- western Aspromonte of SW Calabria, Italy. *Geomorphology* **132**, 111–122 (2011). 40. ISPRA, Progetto IFFI: Inventario dei fenomeni franosi in Italia, at. http://www.isprambiente.gov.it/it/progetti/suolo-e-territorio-1/
- ISPRA. Progetto IFFI: Inventario dei fenomeni franosi in Italia. at, http://www.isprambiente.gov.it/it/progetti/suolo-e-territorio-1/ iffi-inventario-dei-fenomeni-franosi-in-italia (2016).
- 41. ISPRA. Geologia della Sicilia Geology of Sicily. Memorie descrittive della Carta Geologica d'Italia 95, (2014).
- 42. Fukushima, Y., Takada, Y. & Hashimoto, M. Complex Ruptures of the 11 April 2011 Mw 6.6 Iwaki Earthquake Triggered by the 11 March 2011 Mw 9.0 Tohoku Earthquake, Japan. *Bulletin of the Seismological Society of America* **103**, 1572–1583 (2013).
- Tanaka, M., Asano, K., Iwata, T. & Kubo, H. Source rupture process of the 2011 Fukushima-ken Hamadori earthquake: how did the two subparallel faults rupture? *Earth, Planets and Space* 66, 101 (2014).
- Copley, A., Hollingsworth, J. & Bergman, E. Constraints on fault and lithosphere rheology from the coseismic slip and postseismic afterslip of the 2006 M w 7.0 Mozambique earthquake. *Journal of Geophysical Research: Solid Earth* 117, 1–16 (2012).
- Liu, Y., Xu, C., Wen, Y., He, P. & Jiang, G. Fault rupture model of the 2008 Dangxiong (Tibet, China) Mw 6.3 earthquake from Envisat and ALOS data. Advances in Space Research 50, 952–962 (2012).
- Sun, J., Shen, Z., Xu, X. & Bürgmann, R. Synthetic normal faulting of the 9 January 2008 Nima (Tibet) earthquake from conventional and along-track SAR interferometry. *Geophysical Research Letters* 35, L22308 (2008).
- Walters, R. J. et al. The 2009 L'Aquila earthquake (central Italy): A source mechanism and implications for seismic hazard. Geophysical Research Letters 36, L17312 (2009).
- 48. Billi, Á. et al. On the cause of the 1908 Messina tsunami, southern Italy. Geophysical Research Letters 35, 1-5 (2008).
- Billi, A. et al. Reply to comment by Andrea Argnani et al. on "On the cause of the 1908 Messina tsunami, southern Italy". Geophysical Research Letters 36, L13308 (2009).
- Argnani, A. et al. Comment on "On the cause of the 1908 Messina tsunami, southern Italy" by Andrea Billi et al. Geophysical Research Letters 36, L13307 (2009).
- Favalli, M., Boschi, E., Mazzarini, F. & Pareschi, M. T. Seismic and landslide source of the 1908 Straits of Messina tsunami (Sicily, Italy). *Geophysical Research Letters* 36, L16304 (2009).
- 52. Papanikolaou, I. D., Foumelis, M., Parcharidis, I., Lekkas, E. L. & Fountoulis, I. G. Deformation pattern of the 6 and 7 April 2009, M_w = 6.3 and M_w = 5.6 earthquakes in L'Aquila (Central Italy) revealed by ground and space based observations. *Natural Hazards and Earth System Science* 10, 73–87 (2010).
- Lin, J. & Stein, R. S. Stress triggering in thrust and subduction earthquakes and stress interaction between the southern San Andreas and nearby thrust and strike-slip faults. *Journal of Geophysical Research: Solid Earth* 109, 1–19 (2004).
- Toda, S., Stein, R. S., Sevilgen, V. & Lin, J. Coulomb 3.3. Graphic-rich deformation & stress-change software for earthquake, tectonic and volcano research and teaching - User Guide. USGS Open-File Report 63 at, https://pubs.usgs.gov/of/2011/1060/ (2011).
- Iezzi, F. et al. Coseismic Throw Variation Across Along-Strike Bends on Active Normal Faults: Implications for Displacement Versus Length Scaling of Earthquake Ruptures. Journal of Geophysical Research: Solid Earth 1–25, https://doi.org/10.1029/2018JB016732 (2018).
- Catalano, S., De Guidi, G., Monaco, C., Tortorici, G. & Tortorici, L. Active faulting and seismicity along the Siculo-Calabrian Rift Zone (Southern Italy). *Tectonophysics* 453, 177–192 (2008).
- 57. Faure Walker, J. P. *et al.* Relationship between topography, rates of extension and mantle dynamics in the actively-extending Italian Apennines. *Earth and Planetary Science Letters* **325–326**, 76–84 (2012).
- 58. ISPRA. Progetto CARG (Cartografia Geologica) 1:50000. (2010).

Acknowledgements

This work was funded and supported by the London NERC DTP Scholarship (Grant Number reference: 1492238), NERC Studentship NE/L501700/1, JSPS Fellowship PE15776 and Birkbeck, University of London.

Author Contributions

M.M. and G.R. were the lead authors in writing the manuscript and leading the modelling supported by Z.M. and her code. Z.M., J.R., A.M. and J.F.W. contributed to discussions that led to (i) developing the original idea presented in this manuscript, (ii) interpretations of the results in Figure 4, and (iii) finessing the final text of the manuscript.

Additional Information

Supplementary information accompanies this paper at https://doi.org/10.1038/s41598-019-42915-2.

Competing Interests: The authors declare no competing interests.

Publisher's note: Springer Nature remains neutral with regard to jurisdictional claims in published maps and institutional affiliations.

Open Access This article is licensed under a Creative Commons Attribution 4.0 International License, which permits use, sharing, adaptation, distribution and reproduction in any medium or format, as long as you give appropriate credit to the original author(s) and the source, provide a link to the Creative Commons license, and indicate if changes were made. The images or other third party material in this article are included in the article's Creative Commons license, unless indicated otherwise in a credit line to the material. If material is not included in the article's Creative Commons license and your intended use is not permitted by statutory regulation or exceeds the permitted use, you will need to obtain permission directly from the copyright holder. To view a copy of this license, visit http://creativecommons.org/licenses/by/4.0/.

© The Author(s) 2019